





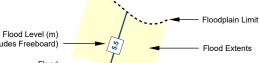


Parks (RDN) Normal Water

Building Footprint

Surface Nanaimo River Delta Undefined Flood

Hazard Area



- 7. This map shows a delineation of the Nanaimo River delta. This area may be subject to additional pro-

- Cadastral information supplied by ParcelMap BC / Land Title and Survey Authority of British Columbia (accessed September 2)

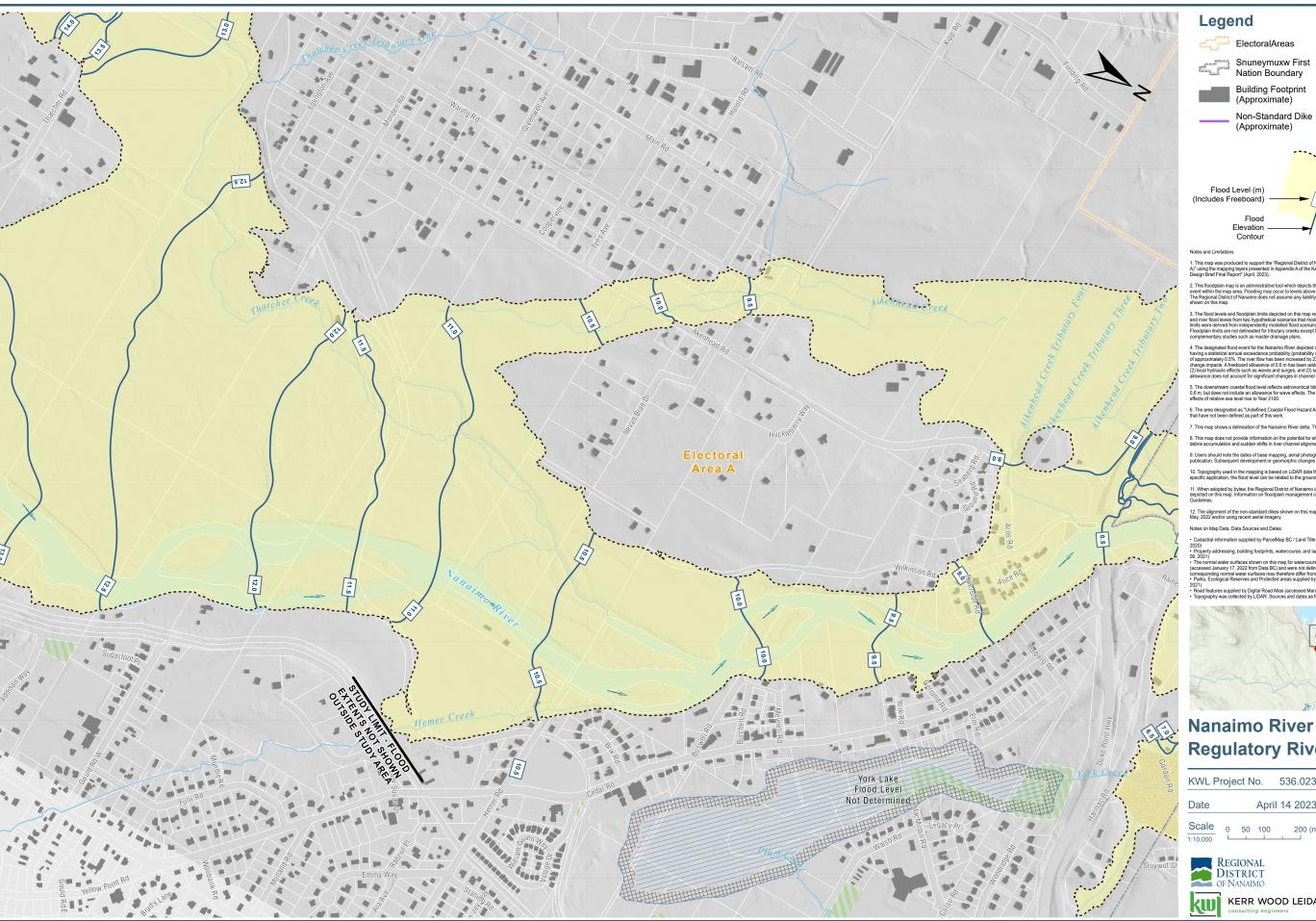


Nanaimo River Regulatory River Floodplain Map

Schedule A

Map 1 of 3

KERR WOOD LEIDAL



Legend



ElectoralAreas

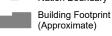


Watercourses



Parks (RDN)

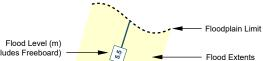
Hazard Area



Elevation -Contour

Normal Water Surface

Nanaimo River Delta Undefined Flood



- Cadastral information supplied by ParcelMap BC / Land Title and Survey Authority of British Columbia



Nanaimo River Regulatory River Floodplain Map

KWL Project No. 536.023

April 14 2023

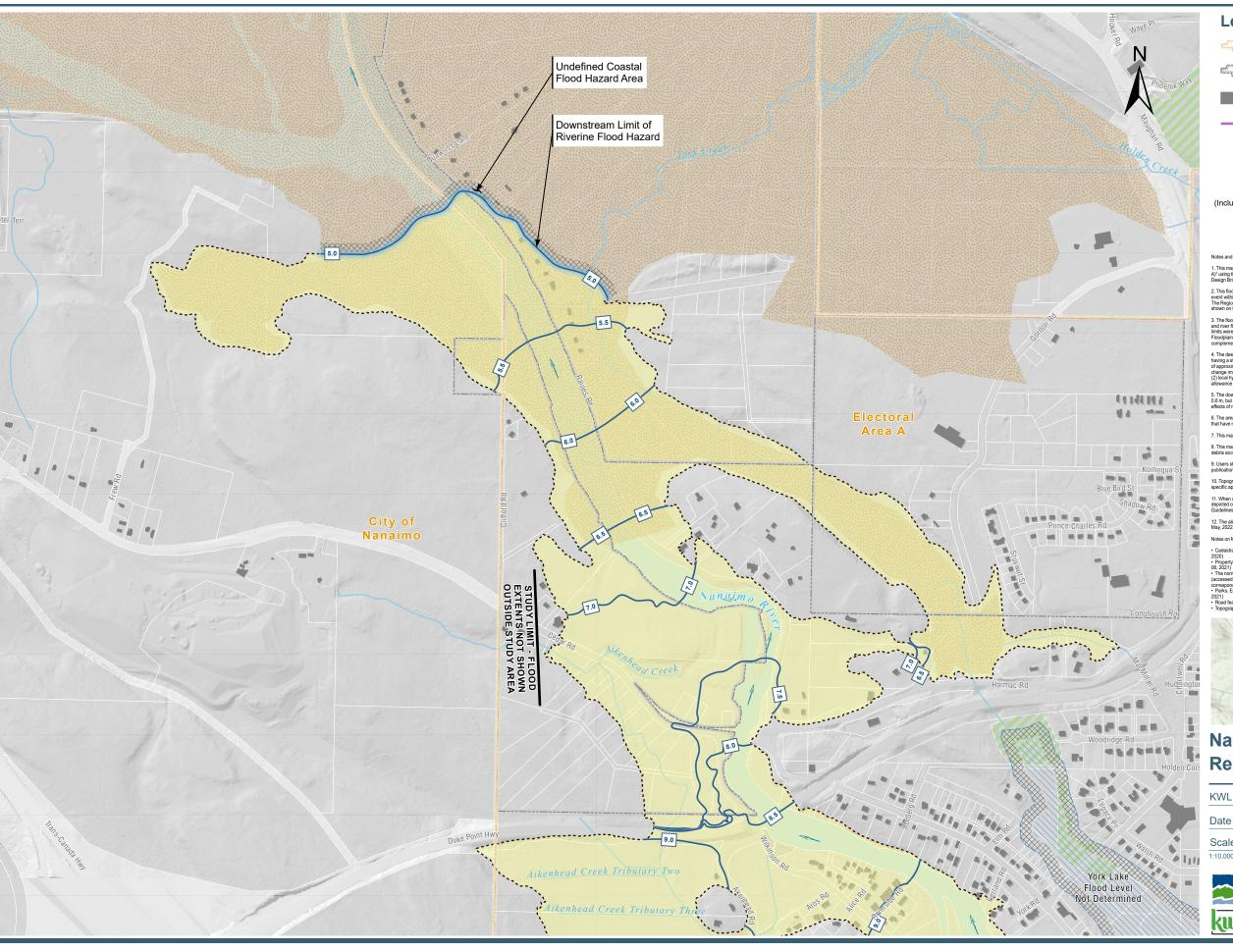
Schedule A

Map 2 of 3

Scale 0 50 100 200 (m)







Legend



ElectoralAreas

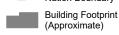


Watercourses



Contour

Parks (RDN)

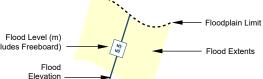


Normal Water Surface

___ Non-Standard Dike (Approximate)

Nanaimo River Delta Undefined Flood

Hazard Area



- 1. This map was produced to support the "Regional District of Nanaimo Floodplain Management Bylaw No. 1469.03, 2022 (Schedul A)" using the mapping layers presented in Appendix A of the Kerr Wood Leidal Associates Ltd. report "Nanaimo River Flood Mapping Design Brief Flank Report (April, 2023).

- 7. This map shows a delineation of the Nanaimo River delta. This area may be subject to additional

- Cadastral information supplied by ParcelMap BC / Land Title and Survey Authority of British Columbia (accessed Se



Nanaimo River Regulatory River Floodplain Map

KWL Project No. 536.023

Schedule A

Map 3 of 3

April 14 2023

Scale 0 50 100 200 (m)



Vertical Datum: Canadian Geodetic Vertical Datum of

KERR WOOD LEIDAL