





RDN's Approach to Adaptation




- Flood Risk Assessment Report (part of HRVA, 2019)
- Strategic Initiatives: SLR & Climate Adaptation Program & Interdepartmental Working Group; CATAC
- Projects: Floodplain mapping, geo hazard risk assessments
- **Development Controls:** Floodplain Bylaw, DPAs, Estuary Conservation Areas, OCP, Zoning & Subdivision regs.
- Infrastructure Planning & Asset Management Program
- Emergency management program
- Community education & volunteers incl. DWWP Program,
 Search and Rescue

⁺ Overview – Flood Management



Regional **Assessment**



RDN Interdepartmental Working Group

Flood Mapping for Priority Floodplains



Implementation

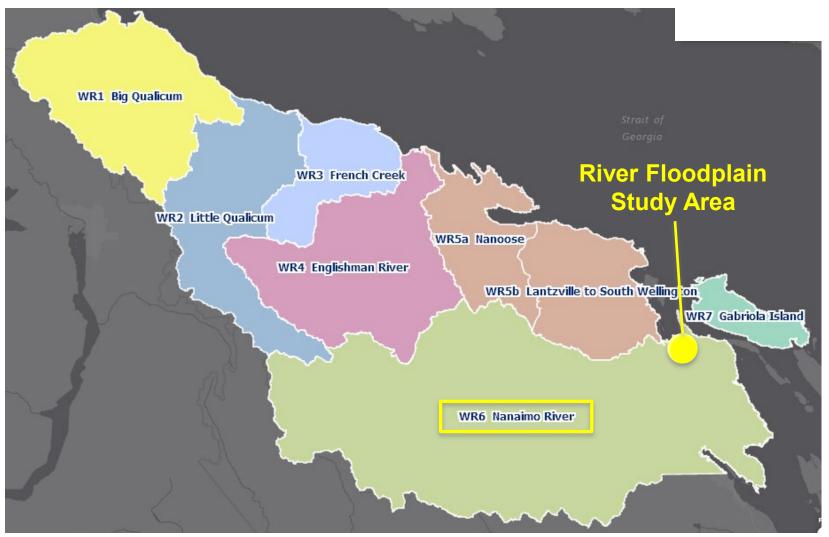
2019

2020 - 2023

2023+

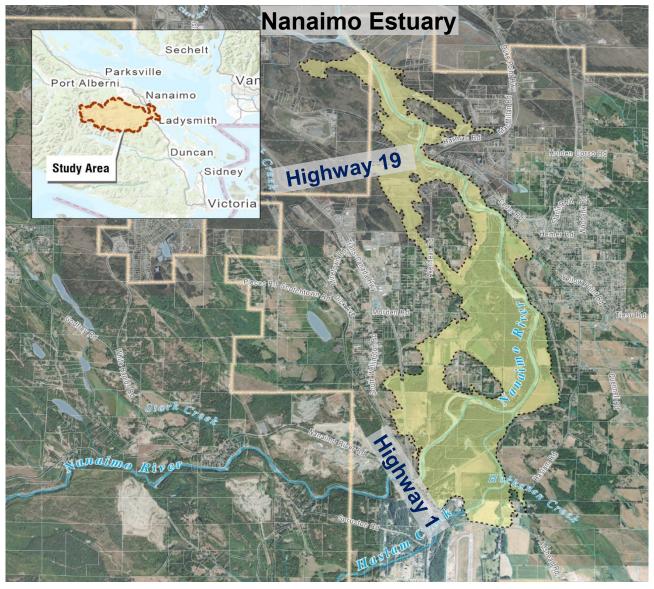
About the River Projects





+

River Floodplain Study Area







Overall Project Goal/ Objectives



- Update the regulatory flood hazard maps for the Nanaimo River
- Conduct a high-level flood risk assessment
- 3. Provide information to support present-day and future local government services
- 4. Communicate the findings

Study Approach

* Regulatory Flood Mapping Approach

Topography & Bathymetry Data

channel and floodplain shape

2. Hydrologic Assessment

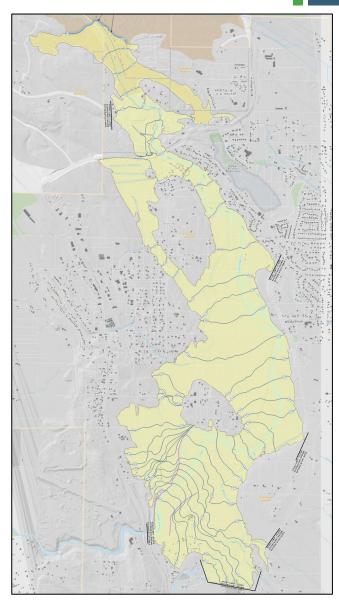
- flood flow size and shape
- climate change allowance

Hydraulic Modelling

- translating flow to water level
- sea level rise

4. Mapping

- map background features
- map floodplain limits and flood levels





Risk Assessment Approach



Hazard Identification

Consequence Assessment

Risk Evaluation

- Flood hazard mapping
- Includes small and large size floods
- Includes existing and future flood hazards

- Community Engagement
- Quantify flood impacts
- Flood exposure mapping

- Develop risk scores
- Quantify annual losses



Consequence Variables Assessed



Assess the direct exposure of key tangible community elements:



Buildings Inundated



People in Inundated Area



Transportation Disruption



Water Infrastructure

- Other Consequence Variables considered at a high level:
 - Tourism businesses
 - Agricultural Lands
 - Highway Infrastructure
 - Cultural sites
 - Septic fields and private wells

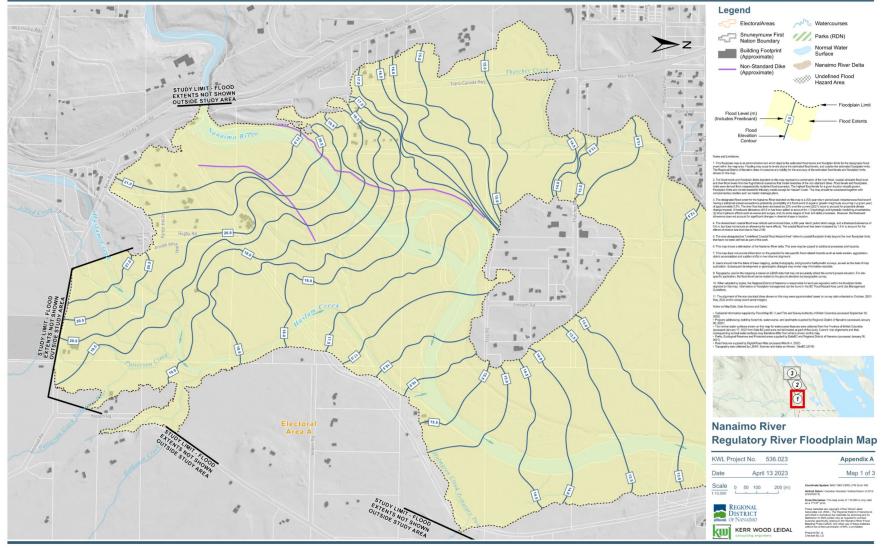
- Ecological habitat
- Water quality
- Other infrastructure services
- Business disruption/productivity
- Future development

Findings



Nanaimo River Floodplain Maps

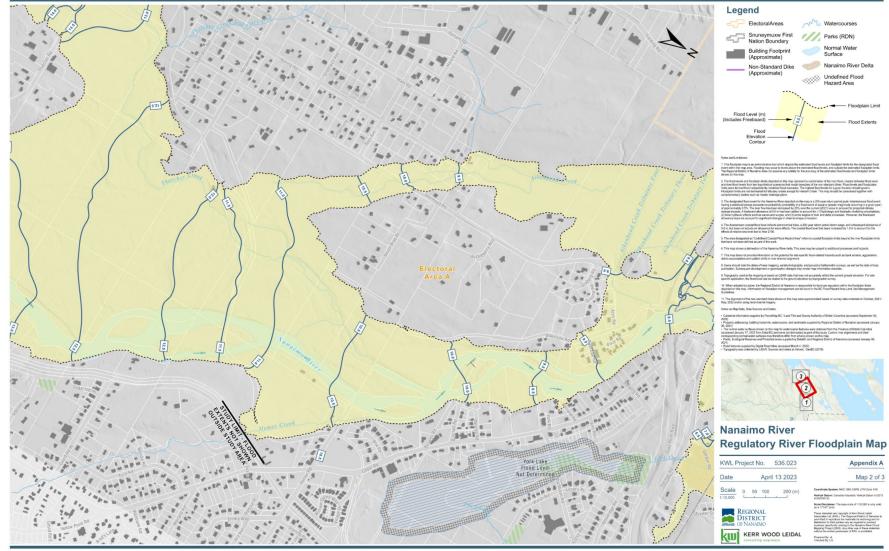






Nanaimo River Floodplain Maps

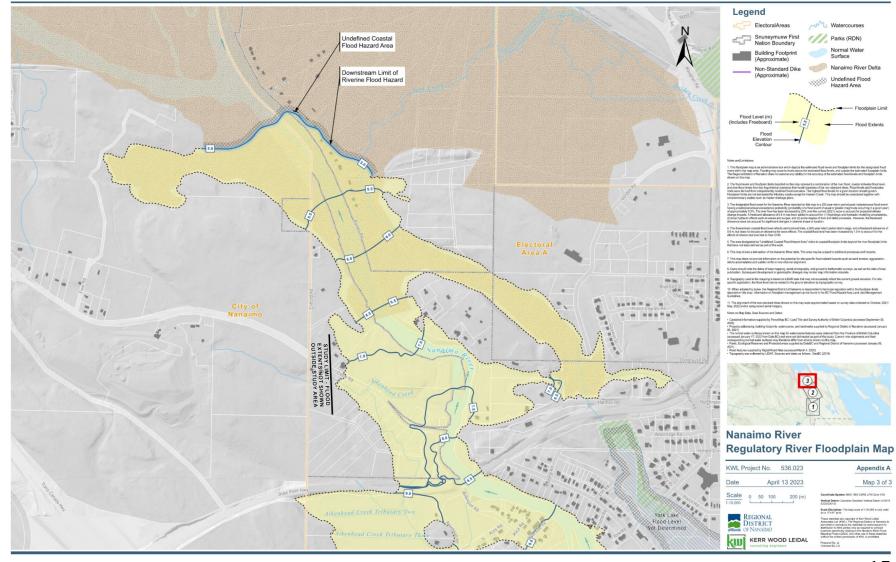






Nanaimo River Floodplain Maps











	Nanaimo River
Residential Communities	RiversideSnuneymuxw First Nation
Critical Roads	Alice RoadAkenhead RoadRaines RoadRiverside RoadWilkinson Road
Federal Infrastructure	Nanaimo River Hatchery
Water Infrastructure	Harmac Water Supply System

Implementation



* Implementation – Advancing Resiliency



NEW Shaping Our Future 2040

- Proposed policies adaptation & mitigations
- Proposed advocacy policies to improve legislation, Guidelines & prov/fed funding



NEW Land Use Regulations

- Proposed Flood Hazard Management **Bylaw**
- Proposed Coastal Flood Hazard DPA

NEW Operational Policies

- Geotechnical Information for Building Inspectors
- Flood Hazard Bylaw Exemptions for **Planners**

Communications & Education

- RDN Webpage
- Project Overview Reports
- GIS digital map application coastal & river floodplain maps
- On-going staff orientation & training

⁺ Thank You/ Hay ch q'a/ Merci



For More Information:

RDN webpage:

www.getinvolved.rdn.ca/river-floodplain-map-update

Project Manager:

Jamai Schile, Senior Planner Regional District of Nanaimo jschile@rdn.bc.ca

