#### NANOOSE BAY PENINSULA WATER SERVICE AREA

UPGRADES AND
IMPROVEMENTS
REFERENDUM – NOVEMBER 15

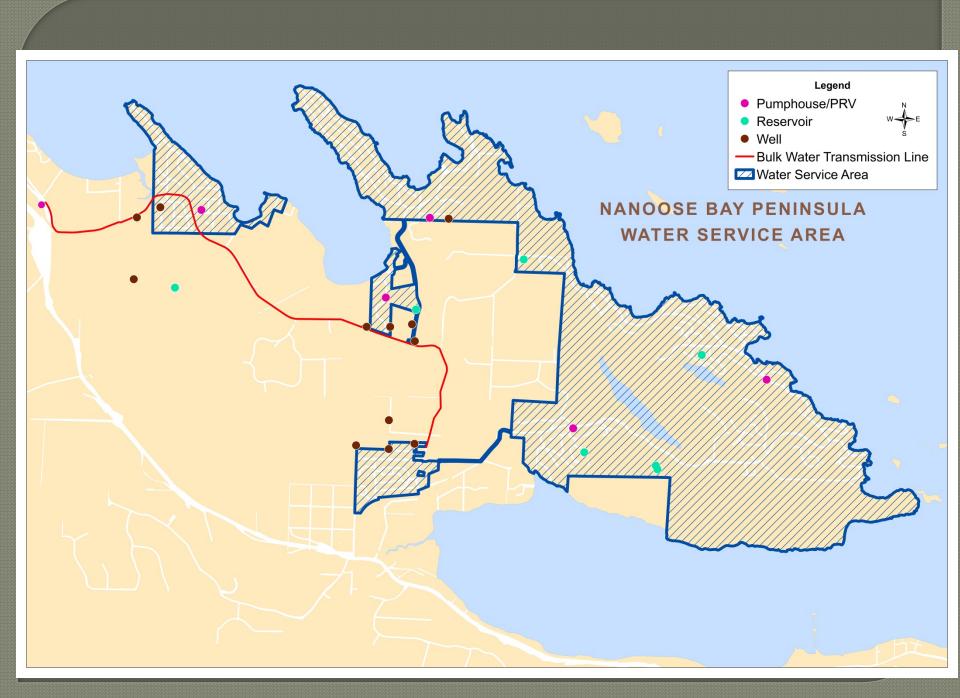
### What we will cover tonight

- Discuss the referendum on borrowing \$2.6 million for upgrades and improvements
- Provide an update on the Englishman River Water Service

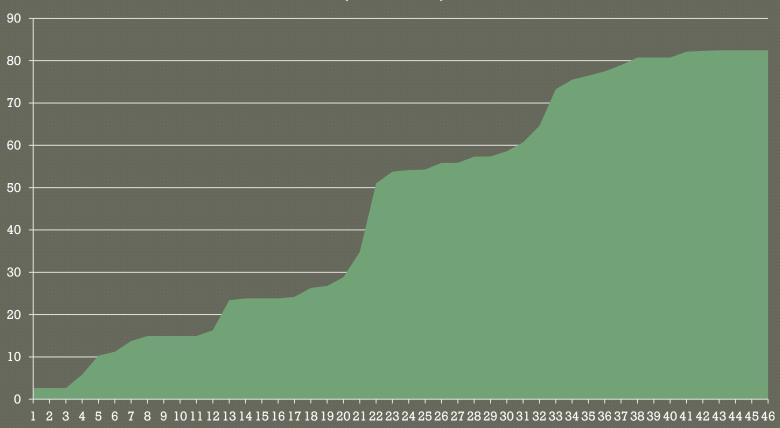
#### What is the NBPWSA?

- 7 Systems in one
  - Madrona, Wall Beach, Driftwood, Nanoose, West Bay, Arbutus Park Estates and Fairwinds
- Amalgamation in 2005
- Approximately 82 kilometres of pipe
- Over 325 fire hydrants
- 7 Reservoirs
- 11 Wells
- Pump stations and other facilities





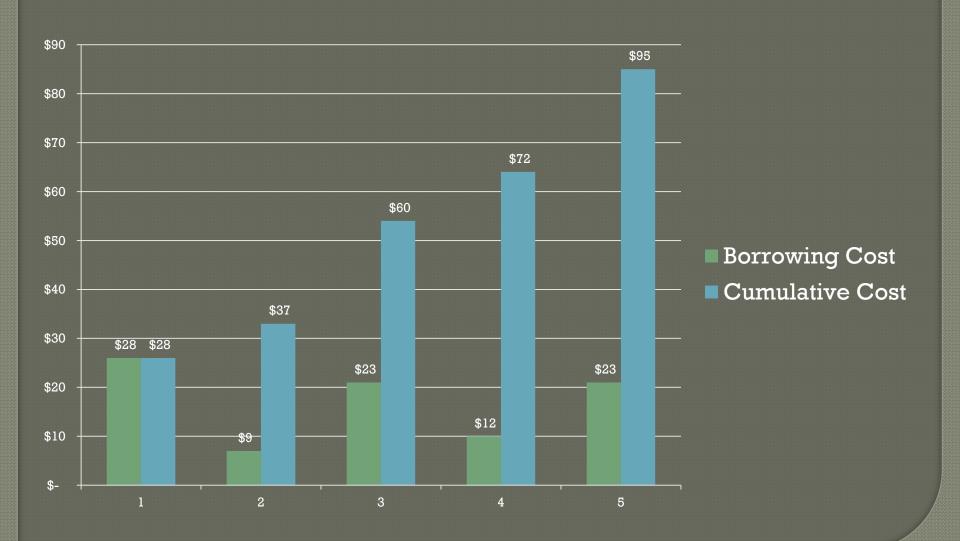
# Pipe Inventory Growth Since 1969 (km's)



1969 - 2014

	Project Description	Borro	Borrowing Required	
2015	Garry Oak Drive PRV	\$	52,300	
2015	Harlequin/Sea Lion Loop & Footbridge	\$	237,500	
2015	Arbutus Crescent Main	\$	167,100	
2015	Hemlock Drive Main	\$	78,000	
2015	Ashcraft Road Main	\$	120,000	
2016	Armstrong / McDivitt Loop	\$	200,600	
2016	West Bay PRV Upgrade	\$	12,700	
2017	Marine Drive Watermain Replacement	\$	155,100	
2017	Garry Oak Drive &Spruce Lane Main	\$	260,000	
2017	Anchor Way Watermain Replacement	\$	229,700	
2018	West Bay Pump house Upgrade	\$	114,900	
2018	Dolphin Drive Main	\$	100,000	
2018	Outrigger Road Main	\$	122,600	
2018	DCC Major Update Study	\$	11,500	
2019	Dorcas Point Rd Main	\$	612,671	
		Total \$	2,474,671	

# Estimated Annual Parcel Tax 5 Year Construction Period – 20 Year Amortization



#### Some Questions You May Have

- Who pays?
- Can we use reserves?
- How much will this cost me?
- Will development contribute to the cost?
- Why doesn't development pay for everything?
- What if the referendum fails?

#### Questions?

Thank you

## Englishman River Water Service Update

- No referendum in November
- What will be the total cost for Nanoose?
- Next steps
  - Grant funding requests
  - Phased design
  - Discussions with Island Health

#### Nanoose Bay Peak Daily Water Supply/Demand

